Suburb Profile Report

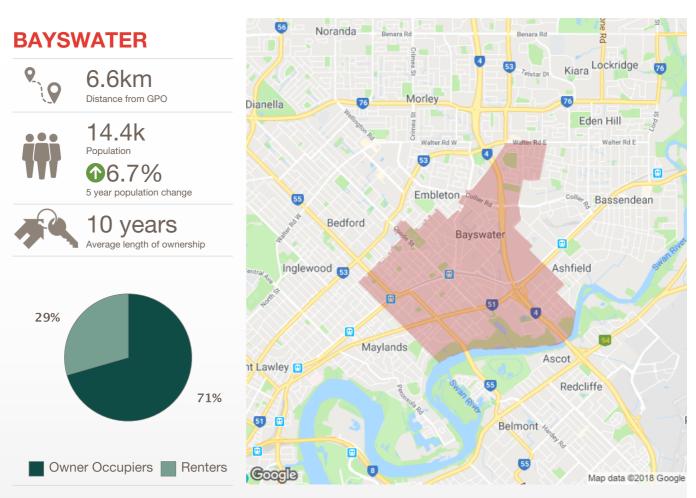
Bayswater WA 6053

Prepared on: 06 July 2018

Phone:0862463160Email:admin@fngenesis.com.au







The size of Bayswater is approximately 9.8 square kilometres. It has 33 parks covering nearly 7.2% of total area. The population of Bayswater in 2011 was 13,525 people. By 2016 the population was 14,436 showing a population growth of 6.7% in the area during that time. The predominant age group in Bayswater is 30-39 years. Households in Bayswater are primarily couples with children and are likely to be repaying \$1800 - \$2399 per month on mortgage repayments. In general, people in Bayswater work in a professional occupation. In 2011, 67% of the homes in Bayswater were owner-occupied compared with 67.7% in 2016. Currently the median sales price of houses in the area is \$565,000.

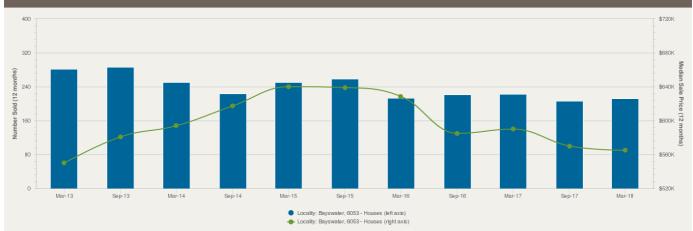
Total dwellings	Total new listings*	Median Value	Total number currently listed
5,218	182	\$570,734	102
1,952	39	\$385,662	56

*Total number of unique properties listed for sale over the past 12 months.



HOUSES: FOR SALE

Number Sold vs. Median Sale Price



Change in Median Price



Average Days on Market vs. Average Vendor Discount

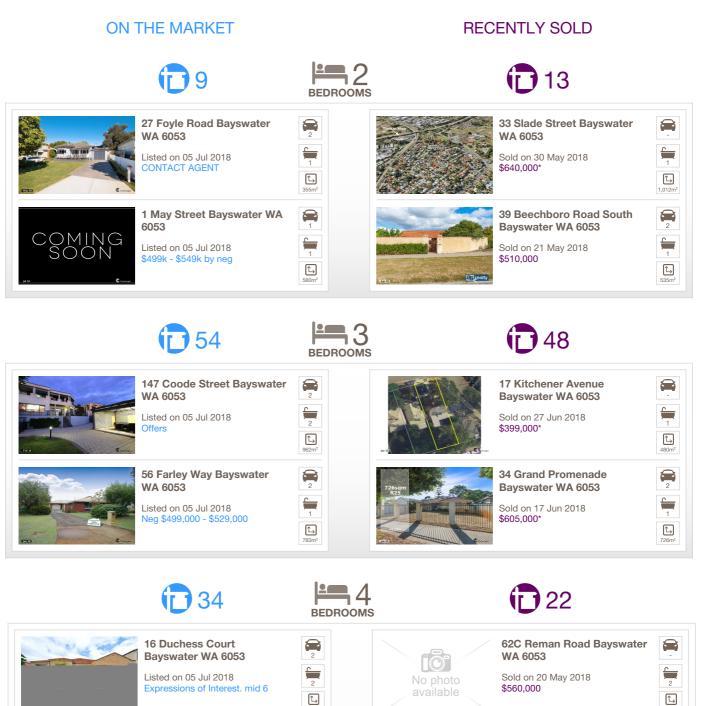


Upper C	SQuartile Price*	\$680,000	The 75th percentile sale price of sales over the past 12 months within the suburb.
\$\$ Median	Price*	\$565,000	The middle sale price of all transactions recorded over the past 12 months within the suburb. Note that sale prices lower than \$10,000 an higher than \$80,000,000 are excluded from the analysis.
S Lower (Quartile Price*	\$475,000	The 25th percentile sale price of sales over the past 12 months within the suburb.

06 July 2018







*Agent advised

WA 6053

Listed on 05 Jul 2018

\$539.990-\$549.990

9 Dunstone Road Bayswater

= number of houses currently On the Market or Sold within the last 6 months

2

î_)

3

1

18B Salisbury Street

Bayswater WA 6053

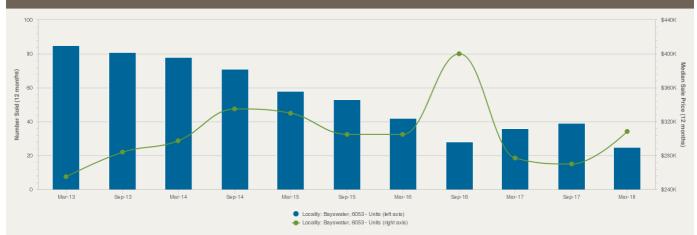
Sold on 08 May 2018

\$812,000

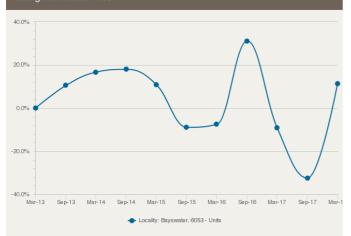


UNITS: FOR SALE

Number Sold vs. Median Sale Price



Change in Median Price



Average Days on Market vs. Average Vendor Discount

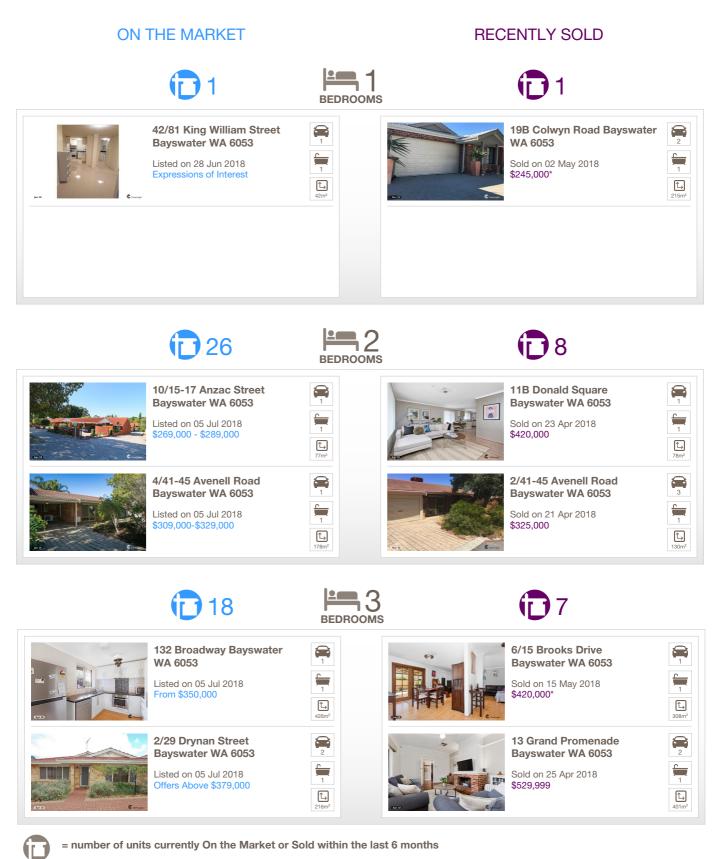


	\$\$\$ Upper Quartile Price*	\$420,000	The 75th percentile sale price of sales over the past 12 months within the suburb.	
	\$\$ Median Price*	\$308,500	The middle sale price of all transactions recorded over the past 12 months within the suburb. Note that sale prices lower than \$10,000 and higher than \$80,000,000 are excluded from the analysis.	
	S Lower Quartile Price*	\$200,000	The 25th percentile sale price of sales over the past 12 months within the suburb.	
	*Statistics are calculated over a rolling 12 month period			





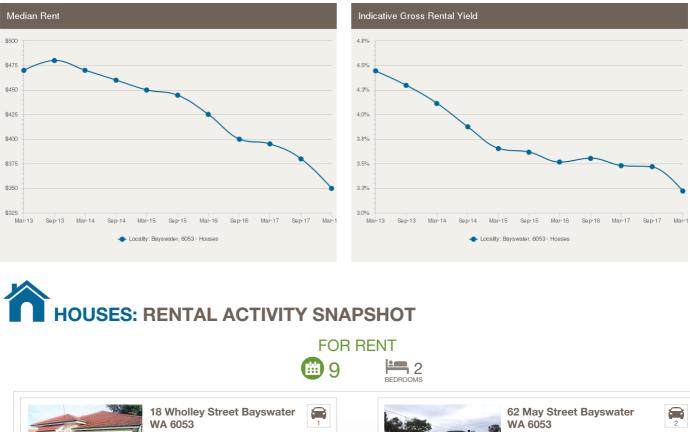
UNITS: MARKET ACTIVITY SNAPSHOT

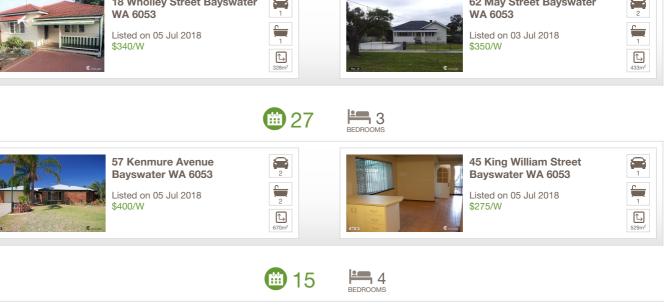


*Agent advised



HOUSES: FOR RENT







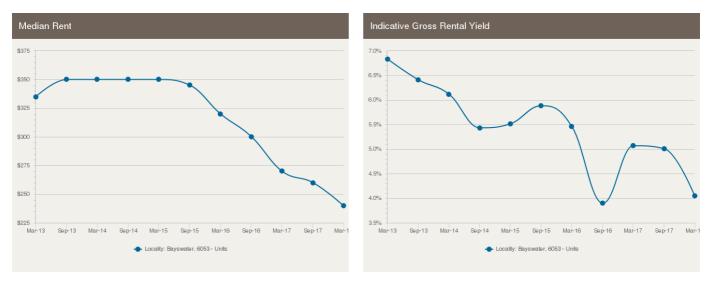
= number of houses observed as On the Market for Rent within the last month

06 July 2018

00



UNITS: FOR RENT



UNITS: RENTAL ACTIVITY SNAPSHOT

FOR RENT **H** 1 BEDROOMS 33 Beechboro Road Bayswater WA 6053 Listed on 28 Jun 2018 \$280/W î., **21 H**2 BEDROOMS 1 1/57 Coode Street 1/21 McWhae Gardens Bayswater WA 6053 Bayswater WA 6053 1 Listed on 05 Jul 2018 Listed on 05 Jul 2018 \$320/W \$350/W ĵ_) î., 24 **H** 3 BEDROOMS 2 25B Babington Crescent 2/1A Skew Road Bayswater Bayswater WA 6053 WA 6053 2 2 Listed on 05 Jul 2018 Listed on 05 Jul 2018 \$375/W \$360/W ĵ_) Ĺ.)

= number of units observed as On the Market for Rent within the last month

06 July 2018

223m



▶ DISCLAIMER

CoreLogic Disclaimer

Whilst all reasonable effort is made to ensure the information in this publication is current, CoreLogic does not warrant the accuracy or completeness of the data and information contained in this publication and to the full extent not prohibited by law excludes all for any loss or damage arising in connection with the data and information contained in this publication.

The listing prices shown represent the first and last listing price CoreLogic recorded in the advertising campaign for the property. In some instances we may have derived the price from the advertisement text. Where we have been unable to derive the price from the advertisement text (for example "Auctions"), the discount calculations will be unavailable.

Census statistics are provided by the Australian Bureau of Statistics (ABS) available at http://www.abs.gov.au/ under Creative Commons Attribution 2.5 (http://creativecommons.org/licenses/by/2.5/au/legalcode).

State Government Copyright Notice and Disclaimer

WA - Based on information provided by and with the permission of the Western Australian Land Information Authority (2018) trading as Landgate.

Publisher

RP Data Pty Ltd trading as CoreLogic Asia Pacific ABN 67 087 759 171 P: 1300 734 318 E: support@corelogic.com.au